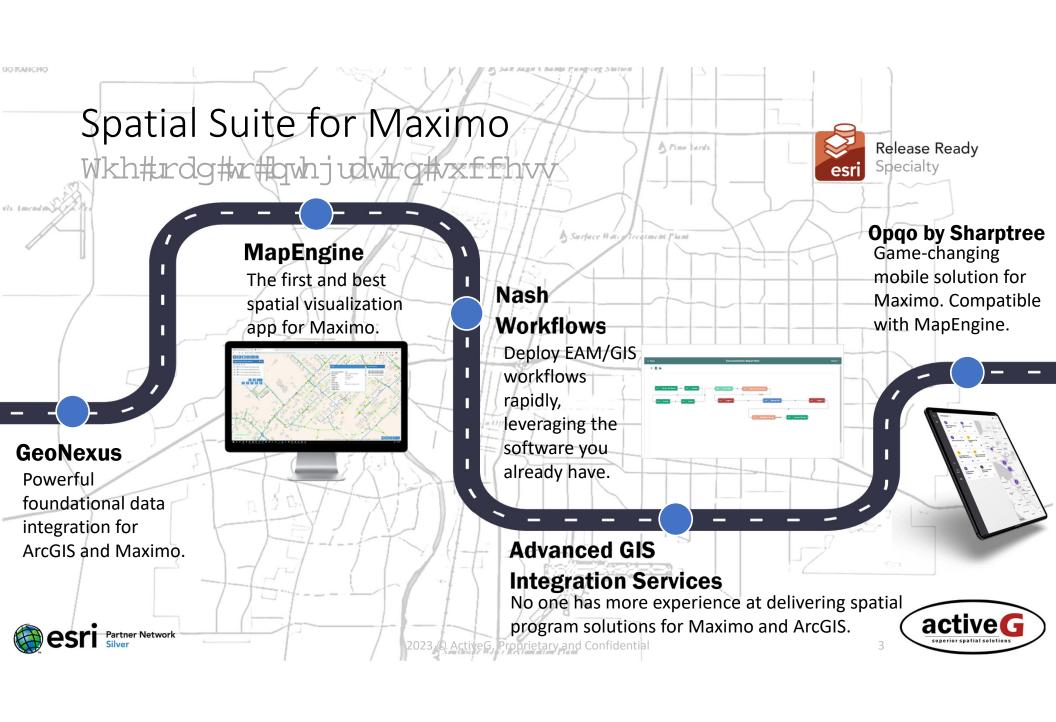
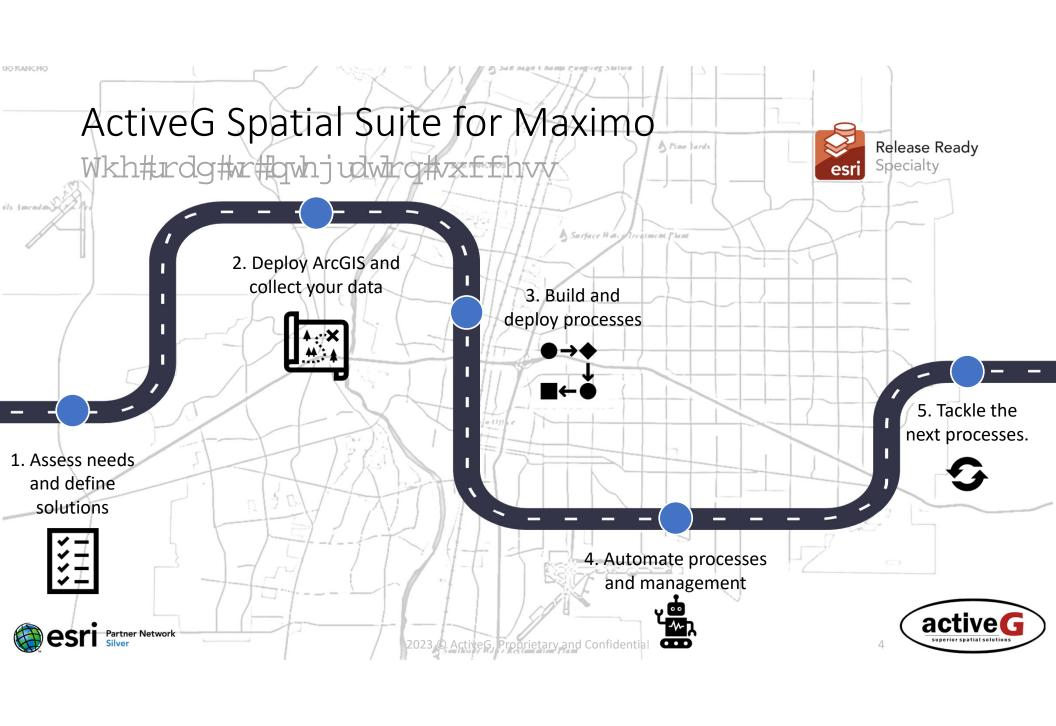
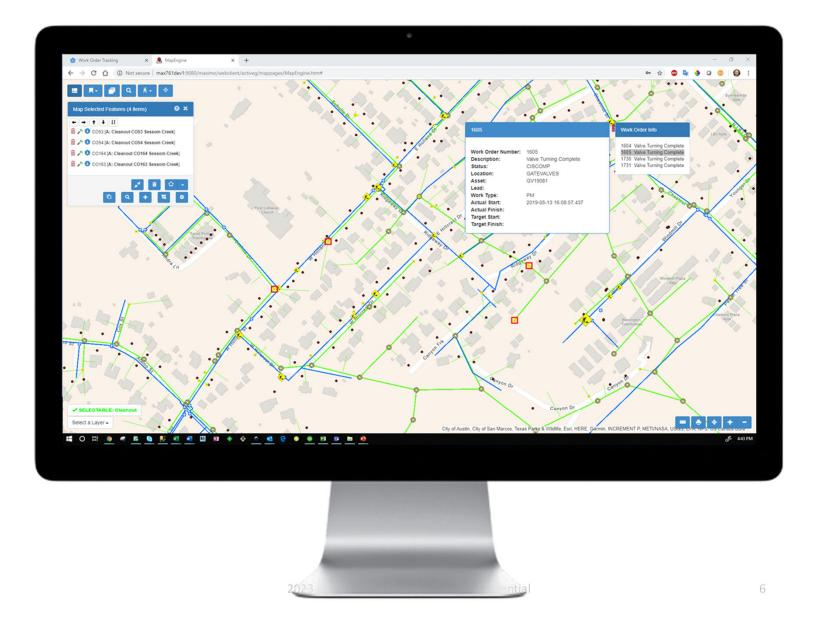


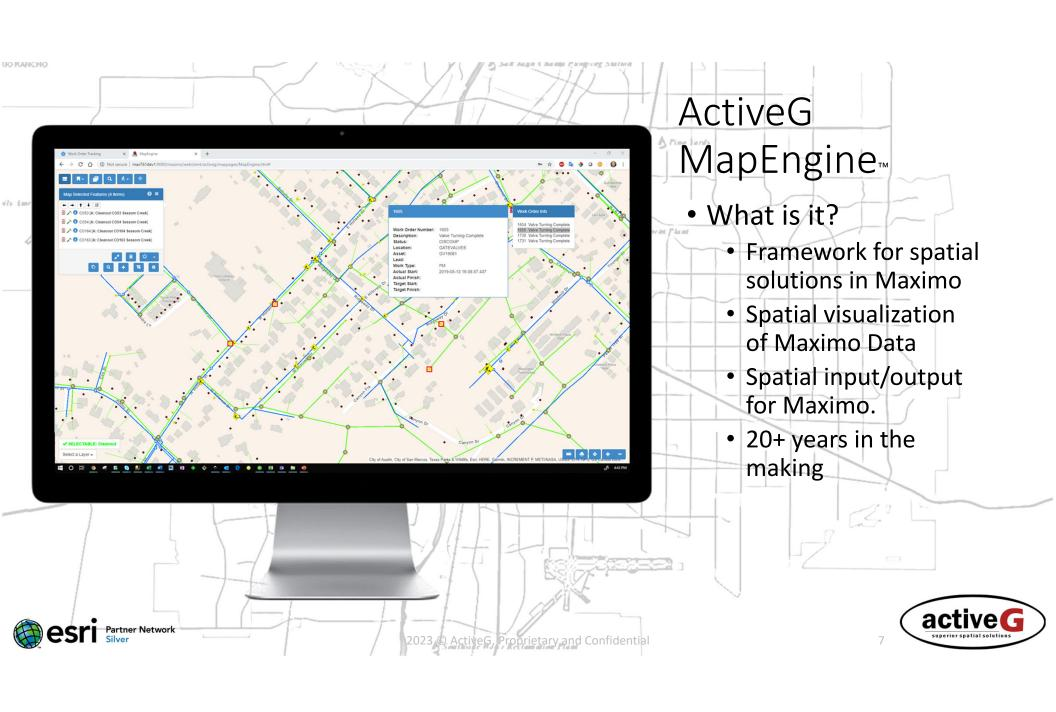
Southide Hope Reclamation Plant





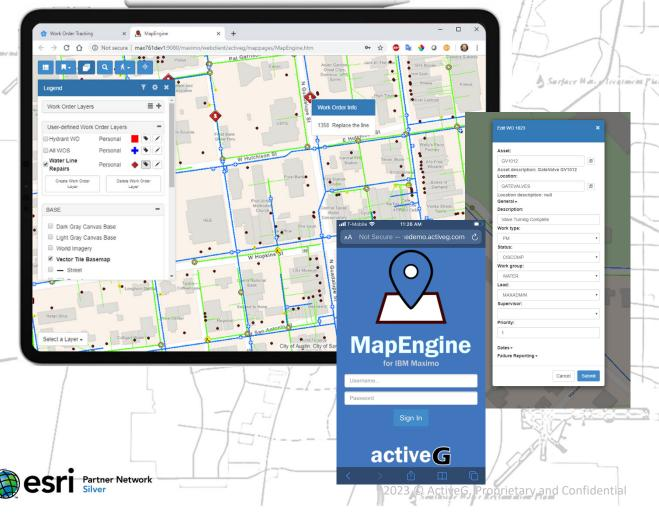






UO RANCHO

# MapEngine Key Features/Benefits



#### Personalization and Flexibility

- Responsive, mobile-friendly
- Bigger map, dual screen-capable
- User-defined work order layers

#### **Deep Searching**

- Define searches that fit business processes
- Summary/report mode
- Leverage Maximo saved queries

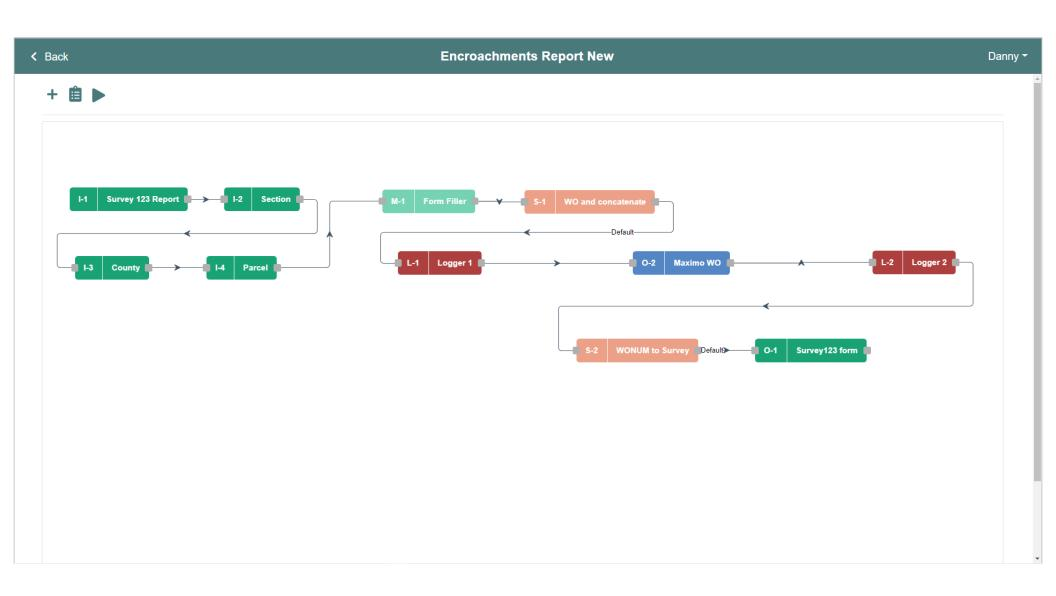
### Mass changes based on geolocation

- Create work orders for selected assets, based on templates
- Update field values on mapselected work orders.

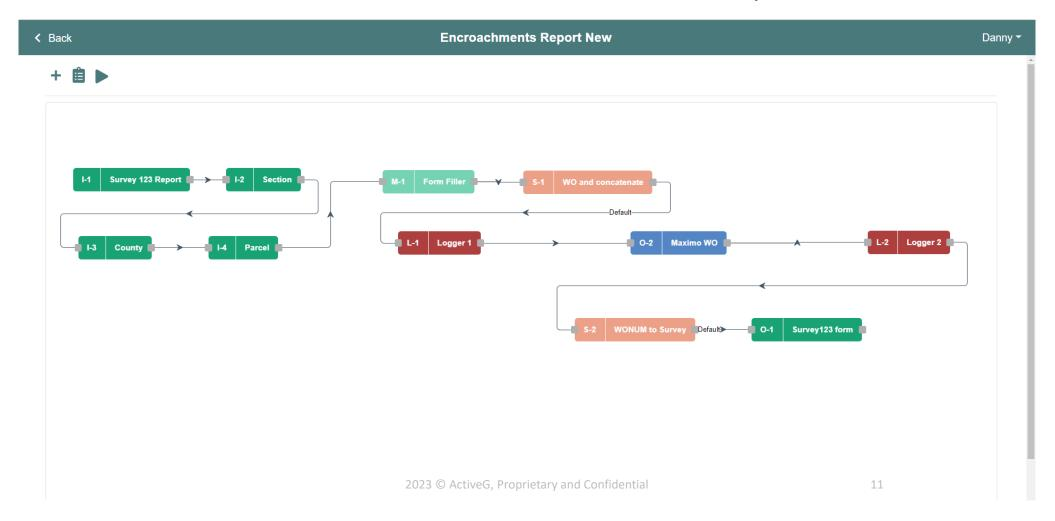
#### Linear

- View work orders
- View linear specifications
- Supports Maximo Linear Asset
  Management





## Z ua † \fl \forall j \forall n 8 Caflu Z \fi | s \forall \pi s fl^\circ s



## Z ua † vfl % j † v′n 8 Caflu Z £ fi | s}£ » fl°

- Powerful, no-code process automation web application for ArcGIS.
- REST API integration with IBM Maximo, ServiceNow, and more.
- Native geo inputs to enrich your asset data.
- Enables Esri field apps with robust business logic.

